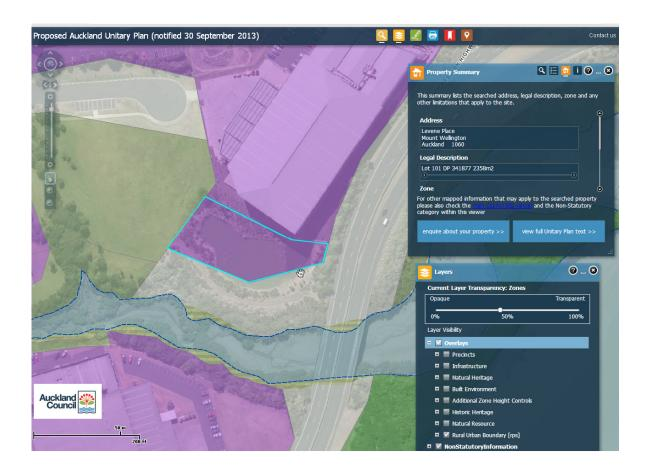
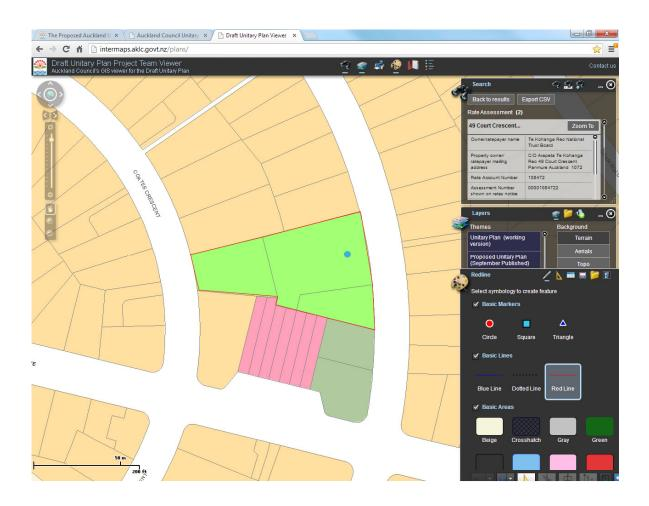


Rule or Section of	
Unitary Plan	Maps -
Subject Site (if	Levene Place, Mt Wellington
applicable)	-
Legal Description (if	Lot 101 DP 341877
applicable)	
Nature of change	
_	Incorrect Zone: Part of Bertrand Reserve.
Changes required to be	Rezone POS Informal Recreation as shown in Attachment 602.
made	



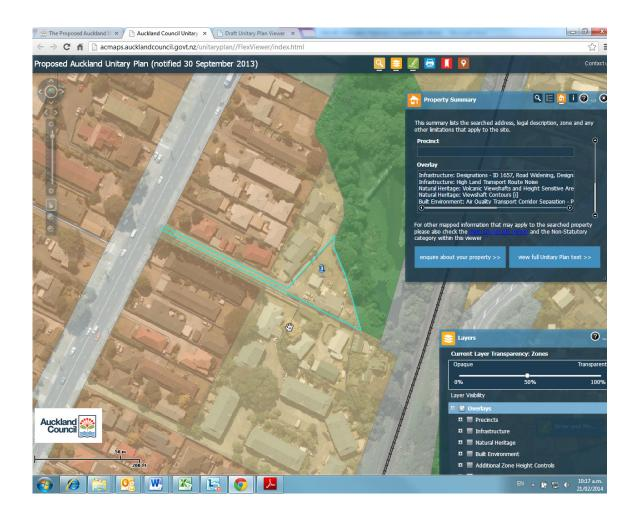


Rule or Section of Unitary Plan	MAPS - ZONE
Subject Site (if applicable)	49 Court Crescent, Panmure
Legal Description (if applicable)	Allotment 18 SECT 2 SM LOTS NEAR VILL OF Panmure
Nature of change	49 Court Crescent and 42 Coates Crescent, Panmure Incorrect zone: Privately-owned Kohanga Reo facility.
Changes required to be	Rezone Mixed Housing Suburban as shown in Attachment 603.
made	The same and the s



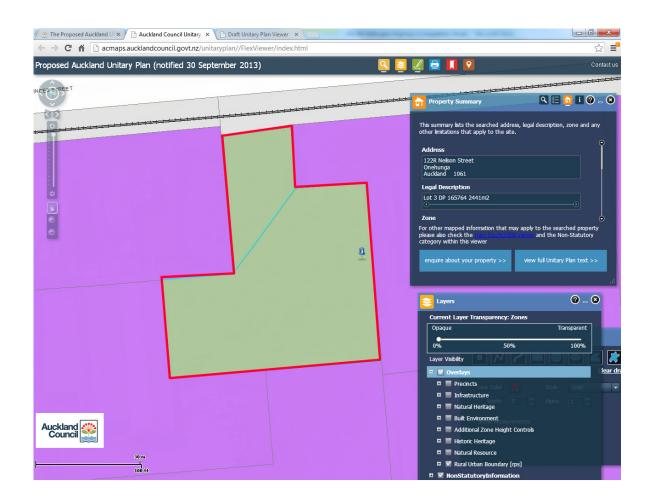


Rule or Section of Unitary Plan	MAPS - ZONE
Subject Site (if applicable)	134a Mt Wellington Highway, Mt Wellington
Legal Description (if applicable)	
Nature of change	134a Mount Wellington Highway, Mt Wellington Incorrect zone:134a Mount Wellington Highway. Council-owned land and utilised for park activities.
Changes required to be made	Rezone POS Informal Recreation as shown in Attachment 604.



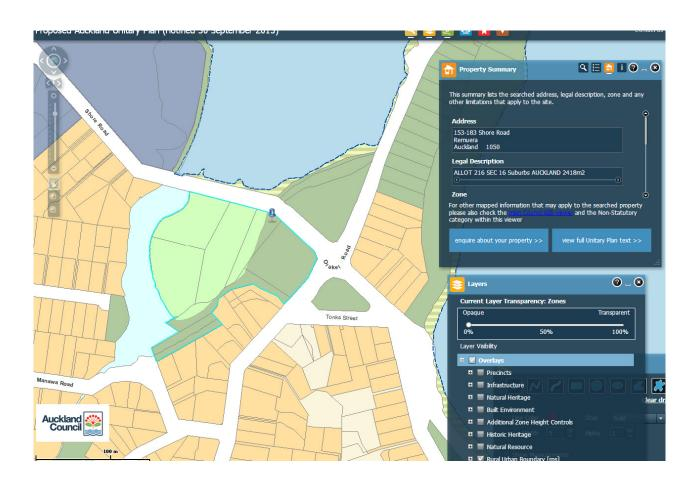


Rule or Section of Unitary Plan	MAPS - ZONE
Subject Site (if applicable)	Byrcroft Reserve
Legal Description (if applicable)	23 SECT 27 VILL OF Onehunga & Lot 3 DP 165764 (Bycroft Reserve, Onehunga)
Nature of change	Incorrect zone: Bycroft Reserve has no recreational capacity and contains a Nationally Vulnerable moss, Fissidens berteroi.
Changes required to be made	Rezone 23 SECT 27 VILL OF Onehunga & Lot 3 DP 165764 to POS Conservation as shown in Attachment 605.





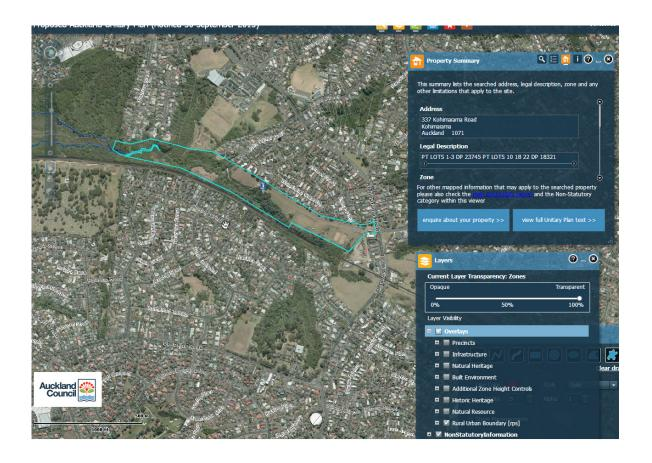
Rule or Section of Unitary Plan	Maps -
Subject Site (if applicable)	153-183 Shore Road Remuera
Legal Description (if applicable)	
Nature of change	Incorrect zone boundaries: Martyn Wilson Fields consists of several separate allotments. The different allotments are used for different types of open space activities.
Changes required to be made	Correct zone boundaries: Martyn Wilson Fields as shown in Attachment 606. The zone boundary should reflect the land uses at the reserve.

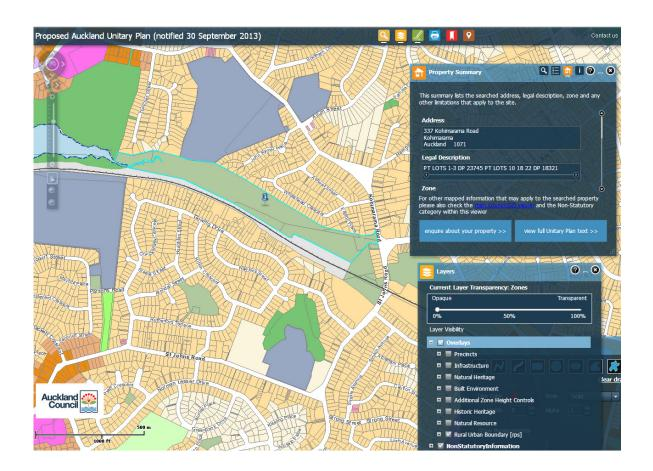






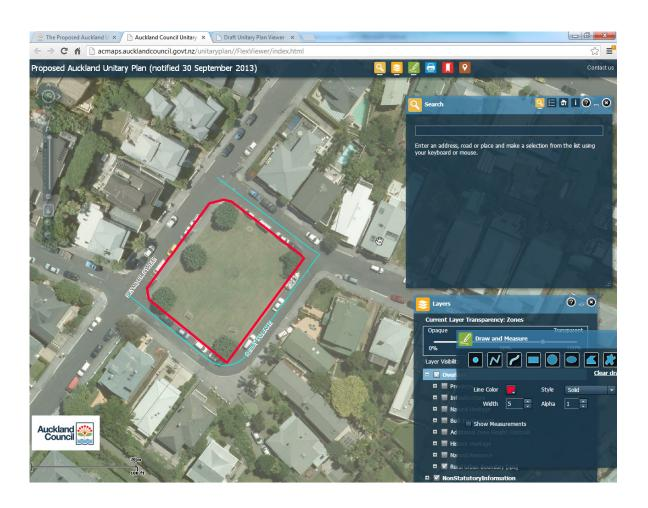
Rule or Section of	
Unitary Plan	Maps -
Subject Site (if	337 Kohimarama Road, Kohimarama
applicable)	, and the second
Legal Description (if	
applicable)	
Nature of change	Incorrect zone: The areas covered in trees are identified as being a
	Significant Ecological Area (land) in the PAUP. The zoning should
	reflect this.
Changes required to be	Correct zone boundaries: Rezone treed area to POS Conservation as
made	shown in Attachment 607.





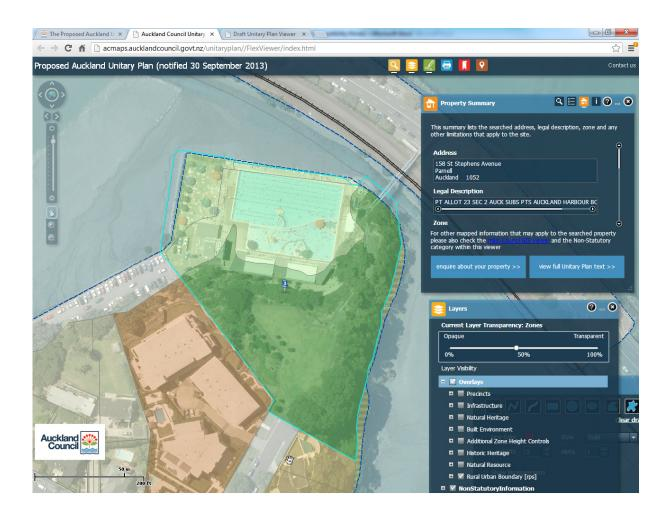


Rule or Section of	
Unitary Plan	Maps -
Subject Site (if	Selby Square, Saint Marys Bay
applicable)	
Legal Description (if	Allotment 183 SECT 12 SBRS OF Auckland
applicable)	
Nature of change	Selby Square, Saint Marys Bay
_	Incorrect zone: Selby Square – the square is designated as Local
	Park (designation 515 Selby Square Local Park in the PAUP).
Changes required to be	Rezone grassed 'square' POS Informal Recreation as shown in
made	Attachment 608.



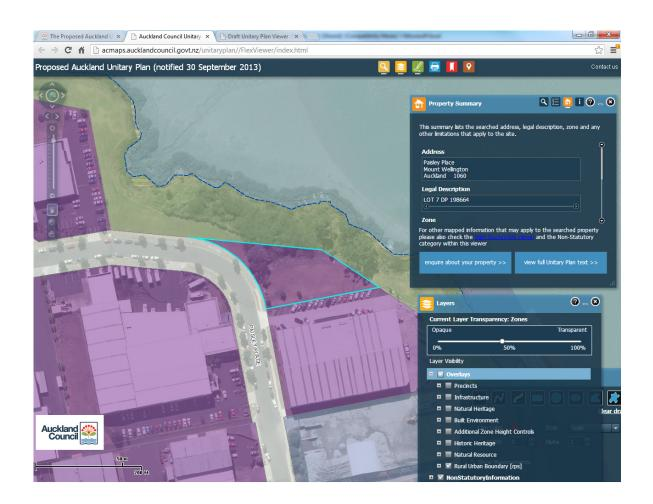


Rule or Section of Unitary Plan	Maps -
Subject Site (if	Maps - 158 St Stephens Avenue, Parnell
applicable)	,
Legal Description (if	
applicable)	
Nature of change	158 St Stephens Avenue, Parnell Incorrect zone boundaries: Parnell
	Baths and Pt Resolution Reserve – the current zoning (part POS
	Conservation and part POS Sport and Active Recreation) does not
	accurately reflect the split between the Parnell Baths and its
	surrounds and the adjoining reserve.
Changes required to be	Amend zone boundaries to accurately reflect the split between POS
made	Conservation and part POS Sport and Active Recreation as shown in
	Attachment 609.



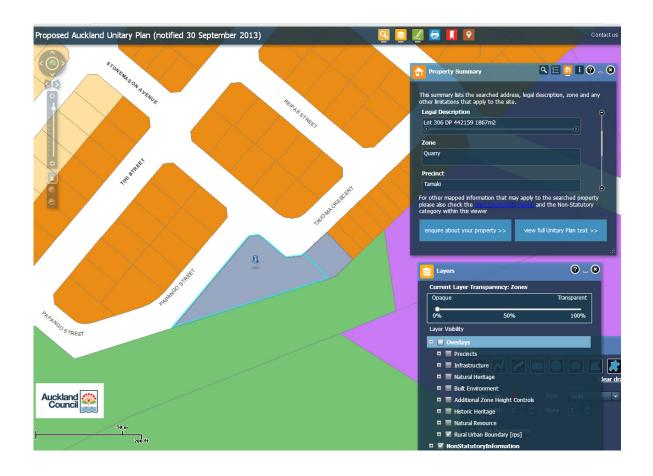


Rule or Section of	
Unitary Plan	Maps -
Subject Site (if	Paisley Place Recreation Reserve, Mt Wellington
applicable)	
Legal Description (if	
applicable)	
Nature of change	Lot 7 DP 198664 (Paisley Place Recreation Reserve)
_	Incorrect zone: Paisley Place Recreation Reserve
Changes required to be	Rezone POS Informal Recreation as shown in Attachment 610.
made	



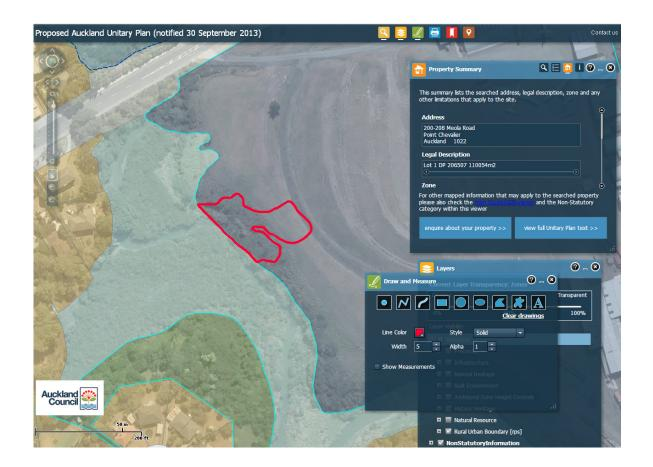


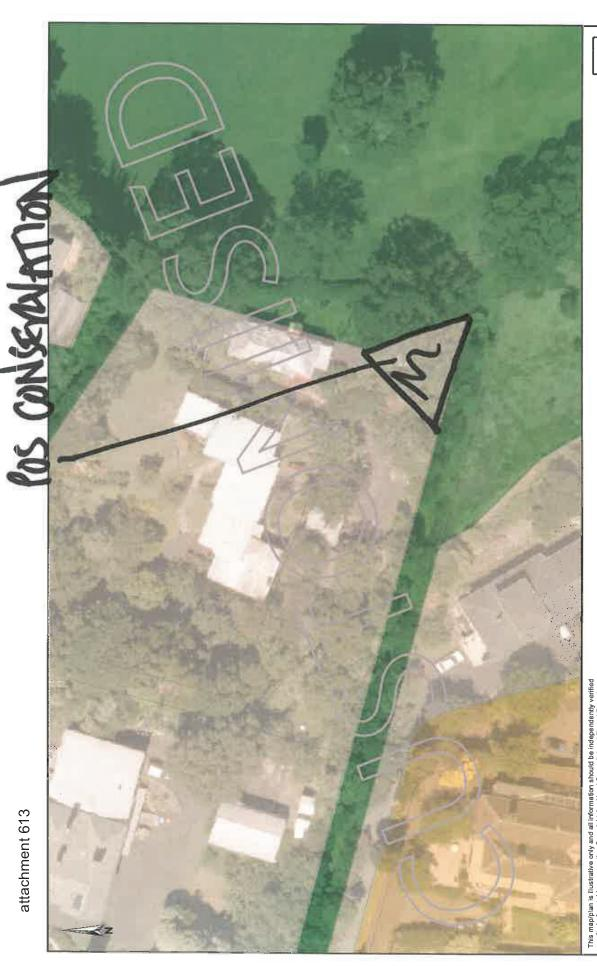
Rule or Section of	
Unitary Plan	Maps -
Subject Site (if	52 Tauoma Crescent, Stonefields
applicable)	
Legal Description (if	
applicable)	
Nature of change	52 Tauoma Crescent, Stonefields
	Incorrect zone: 52 Tauoma Crescent, Stonefields (Lot 306 DP
	442159) – this is owned by council and developed as open space.
Changes required to be	Rezone POS Informal Recreation as shown in Attachment 611.
made	





Rule or Section of	
Unitary Plan	Maps -
Subject Site (if applicable)	Moa Reserve, Point Chevalier
Legal Description (if applicable)	
Nature of change	Pt Allotment 35 SECT 9 SBRS OF Auckland
	Incorrect Zone: Forms part of Moa Reserve, Point Chevalier
Changes required to be	Rezone POS Conservation as shown in Attachment 612.
made	





This map/plan is illustrative only and all information should be independently verified on site before taking any adventive. Only the taking any adventive Auckland Council. Land Parcel Boundary information from LINZ (Crown-Copyright Reserved).

Whilst due care has been taken, Auckland Council gives no warranty as to the accuracy and completeness of any information on this map/plan and accepts no liability for any error, onlission or use of the information.

Auckland Council

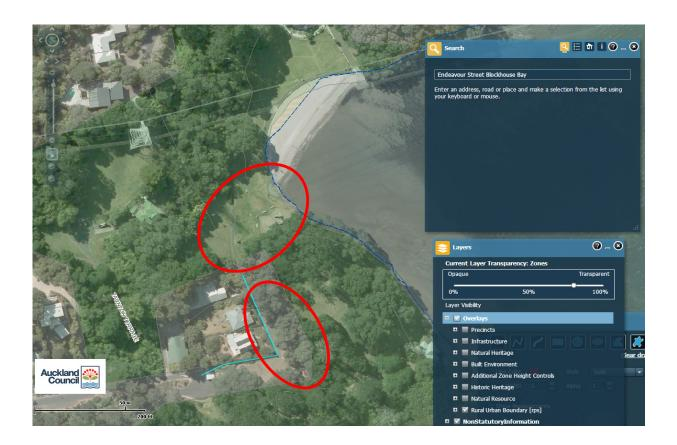
Plan Created: 22/10/13

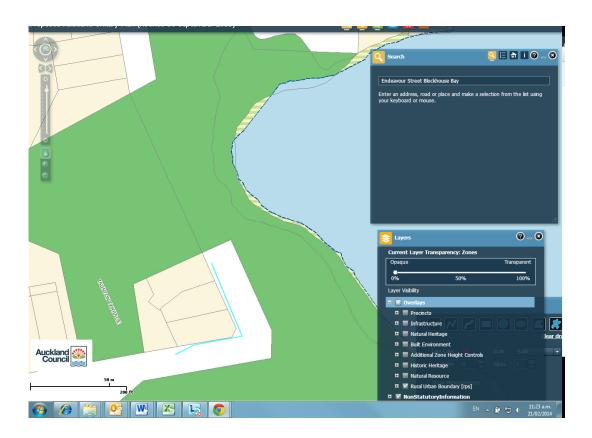
16A Belvedere Street, Epsom (Lot 2 DP 35331)



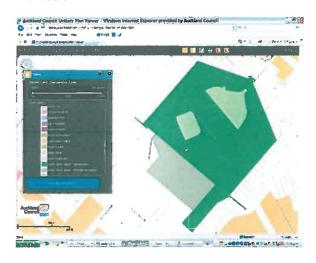


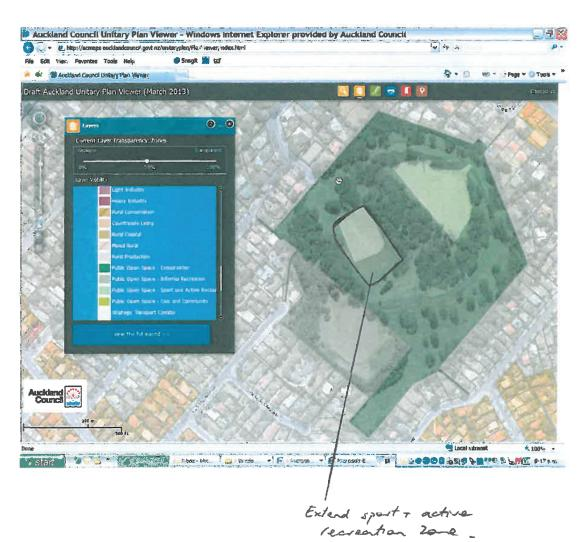
Rule or Section of	Mone
Unitary Plan	Maps -
Subject Site (if	69-79 Endeavour Street, Blockhouse Bay (Blockhouse Bay
applicable)	Beach Reserve)
Legal Description (if applicable)	
Nature of change	Incorrect zone: Allotment 727 PSH OF Waikomiti which comprises both Taunton Terrace and the majority of Blockhouse Bay Beach reserves requires split zoning – conservation zone over the Taunton Terrace portion and informal recreation over the Blockhouse Bay Beach Reserve potion. Three other parcels also need their zonings amended.
Changes required to be	Rezone the Blockhouse Bay Beach Reserve portion of Allotment 727
made	PSH OF Waikomiti, Lot 6 DP 29584 and Pt Tidal Lands Manukau
	Harbour Survey Office Plan 53502 (4300m²) to POS Informal Recreation
	Remove the zoning from Pt Tidal Lands Manukau Harbour Survey Office Plan 53502 (405m²) which is legal road – see map as shown in Attachment 614.

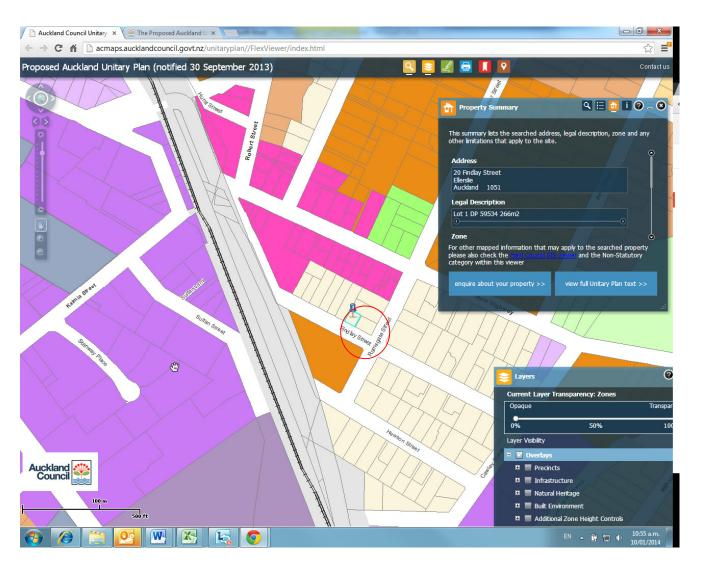




#### Mt Albert



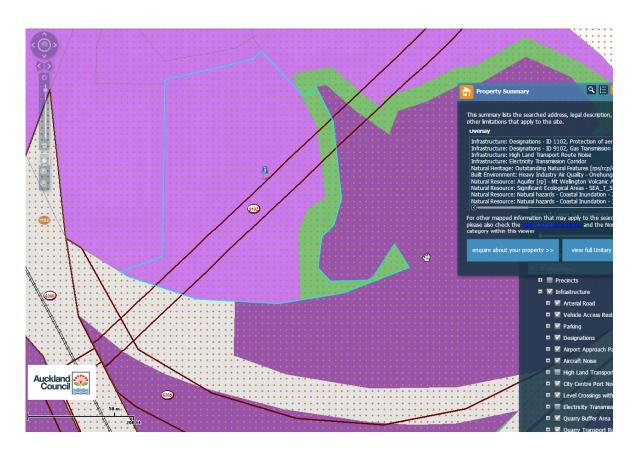






Subject: Plan Modification GIS04

Rule or Section of Unitary Plan	MAPS - ZONE
Subject Site (if applicable)	787- 793 Great South Road, Penrose
Legal Description (if applicable)	
Nature of change	Ensure the Unitary Plan is consistent with the Environment Courts Decision on Plan Change 88 and Private plan Change 223 released on 14 January 2014
Effect of change	Amend zoning which reflects the future railway corridor show the altered location agreed under Plan Change 223. This should match the designation boundary ('6305') shown on the corresponding PAUP Infrastructure Overlay drawing and H13 Map no 1 and 2 of the Isthmus District plan and the location and extent as shown in Attachment 617.
Changes required to be made	Change the zoning to 'Road'



#### 2-20 Stonefields Avenue, 84 and 100 Morrin Road

